

Kane County
Hampshire
16N845 &17N030 Reinking Rd
Sections:18,19-Township:42N-Range:7E
IEPA
New Construction, Rutland West Solar Farm LLC

November 3, 2024

Robert McNeill Surya Powered 141 W. Jackson Blvd. Suite 1692 Chicago, IL 60604 PLEASE REFER TO: SHPO LOG #007102124

SURVEY REQUEST

The Illinois State Historic Preservation Office is required by the Illinois State Agency Historic Resources Preservation Act (20 ILCS 3420, as amended, 17 IAC 4180) to review all state funded, permitted, or licensed undertakings for their effect on cultural resources. We have received information indicating that the referenced project will, pursuant to that law, require comments from our office and our comments follow. Should you have any contrary information, please contact our office at the number below.

According to the information provided there is no federal involvement in your project. Be aware that the state law is less restrictive than the federal cultural resource laws concerning archaeology. Therefore, if your project will use federal loans or grants, need federal agency permits, or is on federal property then your project must be reviewed by us pursuant to the National Historic Preservation Act of 1966, as amended. Please notify us immediately if such is the case.

Portions of the project area are within a zone adjacent to South Branch Kishwaukee River with a high probability of containing significant archaeological resources. Accordingly, a Phase I archaeological survey to locate, identify, and record all archaeological resources within these zones, at a legal minimum, will be required. This decision is based upon our understanding that there has not been any large-scale disturbance of the ground surface (excluding agricultural activities) or major construction activity within the project area which would have destroyed existing cultural resources prior to your project. If the area has been disturbed, please contact our office with the appropriate written and/or photographic evidence. Our most recently updated list of archaeological contractors, maintained as a courtesy, is available on our website. A copy of our letter with the SHPO Log Number should be provided to the selected archaeological contractor to ensure that the survey results are connected to your project.

If you have questions, please contact Jeff Kruchten, Principal Archaeologist, at 217/785-1279 or jeff.kruchten@illinois.gov.

Project effects to historic properties within the visual APE are under review. If you have additional questions abut this, please contact Steve Dasovich, Cultural Resources Manager, at 217/782-7441 or steve-dasovich@illinois.gov.

Sincerely,

Carey L. Mayer, AIA

Archaeology and Geomorphology Services 2220 Mayfair Avenue Westchester, Illinois 60154 708-308-4713 clb2220@gmail.com

November 26, 2024

Mr. Jeff Kruchten Principal Archaeologist Illinois Historic Preservation Office Illinois Department of Natural Resources One Natural Resources Way Springfield, Illinois 62702

Re: SHPO Log #006102124 & 007102124

108 Ac Hampshire East and West Solar Farm

Hampshire, Kane County, Illinois

Dear Jeff:

Enclosed is the Phase I archaeological report for the 108 acre solar farm project located in Hampshire, Kane County, IL.

The archaeological investigation identified eight new archaeological sites within the project area. Four of the sites are historic artifact scatters and four are prehistoric lithic scatters. None of the sites are being recommended as not potentially eligible for the NRHP.

No further archaeological work is recommended. Project clearance for archaeological concerns is recommended.

Please do not hesitate to call me if you have any questions.

Sincerely,

Cynthia L. Balek

Cc: Akshar Patel, Surya Powered

Phase I Archaeological Survey of the 108 Acre East and West Solar Farm Hampshire, Kane County, Illinois

SHPO Log #006102124 SHPO Log #007102124

Prepared for:

Mr. Akshar Patel Managing Partner Surya Powered LLC 141 W. Jackson Blvd, Suite 1692 Chicago, Illinois 60604

Prepared by:

Cynthia L. Balek, Ph.D., RPA 15689 Archaeology and Geomorphology Services 2220 Mayfair Avenue Westchester, Illinois 60154

ARCHAEOLOGICAL SURVEY SHORT REPORT

Illinois Historic Preservation Office Illinois Department of Natural Resources One Natural Resources Way Springfield, IL 62702

Reviewer:		
Date:		
	_Accepted	Rejected
SHPO USE	ONLY (Form	ASSR0886)

SHPO Log #006102124 & 007102124

Locational Information and Survey Conditions

County: Kane

Quadrangle: Pingree Grove 7.5' Project Type/Title: Solar Farm/Hampshire Solar Farm

Funding and/or Permitting Agencies (i.e., CoE, HUD, IEPA, FmHA, etc.): IEPA

<u>Location:</u> Sec: 18 T 42N R7E <u>Natural Division (No.):</u> 3a (Schwegman 1973)

<u>U.T.M.:</u> N. 4662430 to N. 46463357 and E. 379125 o E. 379926

<u>Project Description:</u> The project area consists of 108 acres that is slated for development of a solar farm. It is bordered on the north by Big Timber Road and Reinking Road, on the east by a field break, on the west by a tree line, and on the south by a ditch. The project area is bisected into east and west portions by Reinking Road.

Topography: The project area is located on dissected glacial lake plain (Grimley 2005).

<u>Soils:</u> The soils are mapped as Camden, Brenton, Drummer, Millbrook, Barony, Somonauk, Houghton muck, Selma, and Clare (NRCS 2024a).

Drainage: South Branch of the Kishwaukee River

<u>Land Use/Ground Cover (Include % Visibility):</u> At the time of the survey, the project area was plowed with 75% average visibility.

Survey Limitations: None

Archaeological and Historical Information

<u>Historic Plats/Atlases/Sources:</u> See References Cited.

<u>Previously Reported Sites:</u> There are no previously recorded sites within the project area. However, there are more than 20 archaeological sites reported within a 1.5 km radius of the project area.

Previous Surveys: None

Regional Archaeologists Contacted: IIAS (2024)

<u>Investigation Techniques:</u> The project area was investigated via 5 m interval pedestrian survey, reduced to less than 5 m where artifacts were found.

Time Expended: 4 days

(Curated at): NA

Sites/Find Spots Located: 11K1514-11K1521

<u>Cultural Material:</u> Lithics, historic materials

Collection Techniques: Not collected

Area Surveyed (acres & square meters): 108 acres (437,076 m²) (Form ASSR0886)

ASSR0886								
Results of Investigation and Recommendations: (check one) Phase I archaeological reconnaissance has located no archaeological material; project clearance is								
recommended. XXX Phase I archaeological reconnaissance has located archaeological materials; site(s) does (do) not meet								
requirements for National Register eligibility; project clearance is recommended.								
Phase I archaeological reconnaissance has located archaeological materials; site(s) may meet requirements for National Register eligibility; further testing is recommended.								
Phase II archaeological investigation has indicated that site(s) does (do) not meet requirements for National Register eligibility; project clearance is recommended.								
Phase II archaeological investigation has indicated that site(s) meet requirements for National Register eligibility; formal report is pending and a determination of eligibility is recommended.								
<u>Comments</u> : See Continuation Page								
Archaeological Contractor Information:								
<u>Archaeological Contractor:</u> Archaeology and Geomorphology Services <u>Address/Phone:</u> 2220 Mayfair Avenue, Westchester, Illinois 60154 (708) 308-4713								
Surveyor(s): C. Balek Survey Date(s): November 13, 15-17, 2024								
Report Completed By: Cynthia L. Balek Date: November 26, 2024								
Submitted By (Signature and Title):								
Attachment Check List: (#1 Through #4 are MANDATORY)								
_x_1) Relevant portion of USGS 7.5' topographic quadrangle map(s) showing project location and any recorded sites;								
_x_2) Project map(s) depicting survey limits and, when applicable, approximate site limits and concentration of								
cultural materials; _x_3) Site form(s): (one copy of each form);								
_x_4) All relevant project correspondence;								
_x_5) Additional information sheets as necessary.								
Address Of Contracting Agency To Whom SHPO Comment Should Be Mailed:								
Reviewers Comments:								

CONTINUATION PAGE

A Phase I archaeological reconnaissance of the 108 acre East and West Solar Farm in Hampshire, Kane County, Illinois was conducted. The project area is located in the SW1/4 of the SE1/4 of Section 18 and in the NE1/4 of Section 19, T42N, R7E of the Third Principal Meridian (Figure 1). It is bordered on the north by Big Timber Road and Reinking Road, on the east by a field break, on the west by a tree line, and on the south by a ditch. The project area is bisected into east and west portions by Reinking Road (Figure 2).

A review of the site files maintained by the Illinois State Museum revealed that the project area had not been previously surveyed, nor are there any previously recorded archaeological sites within the project area (IIAS 2024). However, there are more than 20 archaeological sites reported within a 1.5 km radius of the project area. At the time of the General Land Office (GLO) survey in 1839, the project area was in timber (Figure 3). No structures are depicted in the project area on the 1839 GLO map (Figure 3). Examination of the Illinois Public Domain Land Tract Sales Database indicates that the portion of the project area in Section 18 was initially purchased from the government by Thomas Martin on October 6, 1845 (ISA 2024). The portion of the project area in the E1/2 of the NE1/4 of Section 19 was initially purchased by David C. Brady on September 5, 1839 and the portion in the NW1/4 of the NE1/4 by Pellum C. Teeple on November 27, 1841 (ISA 2024).

A structure is first depicted in the project area on the 1860 map in the extreme northwest part of the project area (Figure 3). This structure, which is herein recorded as site **11K1518**, is gone by 1872. Two new structures are depicted in the project area on the 1872 map (Figure 3). Located across the street from one another, they are herein recorded as site **11K1516**. A fourth structure is shown on the 1892 and 1904 maps at the SE/c of the intersection of Reinking and Big Timber Roads (Figure 3). This area of former structure is herein recorded as site **11K1520**. A fifth structure is depicted on the 1967 aerial at the SW/c of the intersection of Reinking and Big Timber Roads and is herein recorded as site **11K1517**. By 2024, there is only one structure left standing, a concrete silo associated with site **11K1516**.

The project area is located on dissected glacial lake plain (Grimley 2005) and exhibits a nearly level to gently undulating topography with low rises and intervening swales. The crests and slopes of some of the rises are eroded and the soil B horizon occurs at the surface. There are nine soils mapped in the project area. Poorly drained soils cover 34% of the project area and include Drummer silty clay loam, Houghton muck, and Selma loam (NRCS 2024a). The somewhat poorly drained Millbrook and Brenton silt loams are mapped in 19% of the project area, moderately well drained soils (Barony, Somonauk, and Clare) occur in 42%, and the well drained and eroded Camden silt loam occurs in 5% of the project area. The poorly drained soils formed under hydrophytic grasses, reeds, and sedges whereas the other soils formed under either mixed hardwood forest, prairie, or a combination of hardwoods and prairie (NRCS 2024b).

At the time of investigation, the vast majority of the project area was recently plowed with 75% average visibility (Figure 2). A small area of grass and trees surrounded the extant concrete silo. The project area was investigated via parallel transects walked at 5 m intervals, reduced to less than 5 m in areas of artifacts. The small area of grass and trees surrounding the silo was visually inspected.

Eight new archaeological sites were identified during this investigation.

11K1514 is an extremely low density prehistoric lithic scatter of unknown temporal and cultural affiliation. The site is located on the crest of a small low rise on dissected glacial lake plain (Figures 1-2). The site was identified based on the presence of two tertiary flakes (Figure 4). This site is recommended as not potentially eligible for the NRHP based on the presence of only two artifacts. No further archaeological investigations are recommended.

11K1515 is a widely scattered low density Late Archaic lithic scatter on the eroded upper slopes and crest of a relatively large, low rise on dissected glacial lake plain (Figures 1-2). The site was identified based on the presence of a secondary flake, a tertiary flake, three broken flakes, two nondiagnostic biface fragments, and a possible Pomranky point (Figure 4). Pomranky points date from 1300 to 500 B.C. and are widely scattered throughout the Great Lakes region (Justice 1987). This point, which measures 52.5 mm long and 33 mm wide, possesses attributes typical for the Pomranky, such as a wide trianguloid shape with excurvate blade edges and oblique orientation of the base (Justice 1987). This site exhibits no artifacts, such as fire cracked rock, that would suggest the possible presence of subsurface features. This site is recommended as not potentially eligible for the NRHP based on the limited number of artifacts scattered over a large area and the absence of artifacts that would suggest possible features. No further archaeological investigations are recommended.

11K1516 is an Early Industrial to Post War (1872-2015) era historic farmstead with standing structure, concrete slabs, foundation, and artifact scatter. The site is situated on a low rise on dissected glacial lake plain on both the east and west sides of Reinking Road (Figures 1-2). The portion of the site on the west side of the road contains a concrete silo, concrete slabs, and concrete foundations while the portion on the east side contains the artifact scatter (Figure 5). Artifacts include stoneware (Bristol slip exterior/Albany slip interior and salt glazed exterior with Albany slip interior), brick fragments, window glass, bottle glass, concrete chunks, porcelain, whiteware (plain, blue transfer print, flow blue), milk glass, iron, and clothing fragments. A structure is depicted in the site area from 1872 to 2015 (Figure 3). The property on which the site is located was owned by three different families throughout the 130 years that the farmstead existed. Presumably, all three families occupied the site. This site is recommended as not potentially eligible for the NRHP as it is unlikely to satisfy Criterion D owing to its long history of occupation by more than one family. No further archaeological investigations are recommended.

11K1517 is a Post War (1967-2020) era historic artifact scatter. The site is located along the west side of Reinking Road on an eroded rise on dissected glacial lake plain (Figures 1-2). A structure is depicted in the site area from 1967 to 2020 (Figure 3). The structure was a ranch style house (Figure 6) that has been completely demolished. The artifacts observed at the site are dominated by limestone, asphalt rubble, and concrete chunks. A porcelain ceramic sherd and bottle glass shard are the only domestic type artifacts that were observed (Figure 6). This site is recommended as not potentially eligible for the NRHP as it is unlikely to satisfy Criterion D. No further archaeological investigations are recommended.

11K1518 is an extremely low density multicomponent prehistoric and Frontier and Urban Industrial (1860-1911) era artifact scatter. The site is situated on a nearly level portion of dissected glacial lake plain in the extreme northern part of the project area (Figures 1-2). A structure is shown in the site area on the 1860 map only (Figure 3). However, the artifact scatter does not contain any structural materials like brick, nails, or window glass, to suggest the former presence of a structure. The artifacts do include four shards of bottle glass (1 green and 1 clear round body shard, 2 clear round bases) and a blue transfer print whiteware sherd (Figure 7). One of the bottle bases is embossed with the makers mark B R G Co. CHICAGO. The B.R.G. Co. represents the Blair-Ruehl Glass Company dating from about 1905 to 1911 (SHA 2024). The prehistoric component is represented by a tertiary flake (Figure 7). This site is recommended as not potentially eligible for the NRHP owing to the uncertainty of a Frontier occupation. No further archaeological investigations are recommended.

11K1519 is an extremely small low density prehistoric lithic scatter of unknown temporal and cultural affiliation. The site is located on a nearly level portion of dissected glacial lake plain (Figures 1-2). The site was identified based on the presence of a tertiary flake and the base to a drill (Figure 7). This site is recommended as not potentially eligible for the NRHP based on the presence of only two nondiagnostic artifacts. No further archaeological investigations are recommended.

11K1520 is an Early Industrial to Urban Industrial (1892-1904) era historic artifact scatter. The site is situated on a low rise on dissected glacial lake plain (Figures 1-2). A house is depicted in the site area on the 1892 and 1904 maps (Figure 3). The owner(s) of the property are not listed. Artifacts found at the site

include stoneware (Bristol slip exterior/Albany slip interior and plain exterior/Albany slip interior), brick fragments, window glass, bottle glass, whiteware (plain, gray transfer print), milk glass, iron, and plastic button (Figure 8). The base of one of the whiteware sherds has the makers mark HOMER LAUGHLIN under "Premium Stone China". The Homer Laughlin China Company was based out of East Liverpool, Ohio and manufactured dinnerware beginning in 1877 and continuing today (Kovel & Kovel 1986). This site is recommended as not potentially eligible for the NRHP as it is unlikely to satisfy Criterion D owing to its relatively recent occupation by an unknown family. No further archaeological investigations are recommended.

11K1521 is a prehistoric isolated find of unknown temporal and cultural affiliation. The site is located on a nearly level portion of dissected glacial lake plain (Figures 1-2). The site was identified based on the presence of a broken flake (Figure 8). This site is recommended as not potentially eligible for the NRHP based on the presence of only a single nondiagnostic artifact. No further archaeological investigations are recommended.

REFERENCES CITED

Elgin Courier

1921 Map of Kane County, Illinois. Elgin, Illinois.

Ensign, D. W., and Co.

1892 Atlas of Kane County, Illinois. Chicago.

Esri

2024 <u>arcgis.com/apps/mapviewer/index.html?webmap=c03a526d94704bfb839445e80de95495</u>. Photo taken March 22, 2024. Accessed November 21, 2024.

General Land Office (GLO)

1839 Illinois General Land Office Survey Plats. ilglos.com. Accessed November 21, 2024.

Grimley, David A.

2005 Surficial Geology of Pingree Grove Quadrangle, Kane County, Illinois. Map IGQ Pingree Grove-SG. Illinois State Geological Survey, Champaign, Illinois.

Hixson W.W. & Company

1935 Plat Book of Kane County, Illinois. Rockford, Illinois.

1942 Plat Book of Kane County, Illinois. Rockford, Illinois.

Illinois Inventory of Archaeological Sites (IIAS)

2024 maps.dnr.illinois.gov. Accessed November 21, 2024.

Illinois State Archives (ISA)

2024 *Illinois Public Domain Land Tract Sales Database for Sections 18 & 19, T42N, R7E.* Illinois Secretary of State Website. Accessed November 21, 2024.

Illinois State Geological Survey (ISGS)

1939 <u>clearinghouse.isgs.illinois.edu/webdocs/ilhap/county/data/kane/flight2/0bwu02033</u>. Accessed November 21, 2024.

1961 chr.isgs.illinois.edu/1961/000976/000976_0046_downsampled. Accessed November 21, 2024.

1967 *chr.isgs.illinois.edu/1967/007434/007434 0182 downsampled.* Accessed November 21, 2024.

Justice, Noel D.

1987 Stone Age Spear and Arrow Points of the Midcontinental and Eastern United States. Indiana University Press, Bloomington, Indiana.

Kovel, Ralph and Terry Kovel

1986 Kovel's New Dictionary of Marks, Pottery & Porcelain 1850 to the Present. Crown Publishers, New York.

Mann, Adin

1860 Map of Kane County, Illinois. Matthews, Crane & Co., Philadelphia.

Middle-West Publishing Co.

1904 20th Century Atlas of Kane County, Illinois. Chicago.

Natural Resource Conservation Service (NRCS)

2024a websoilsurvey.sc.egov.usda.gov. Accessed November 21, 2024.

2024b Official Soil Series Description. www.nrcs.usda.gov. Accessed November 21, 2024.

Rockford Map Publishers

1950 Farm Plat Book and Business Guide, Kane County, Illinois. Rockford, Illinois.

Schwegman, John E.

1973 Comprehensive Plan for the Illinois Nature Preserves System. Part 2: The Natural Divisions of Illinois. Illinois Nature Preserves Commission, Springfield.

Society for Historical Archaeology (SHA)A

2024 sha.org/bottle/makersmarks.htm. Accessed November 22, 2024.

Thompson and Everts

1872 Combination Atlas Map of Kane County, Illinois. Geneva.

United States Geological Survey (USGS)

1992 Pingree Grove, Illinois 7.5' Quadrangle. United States Geological Survey, Washington, D.C.


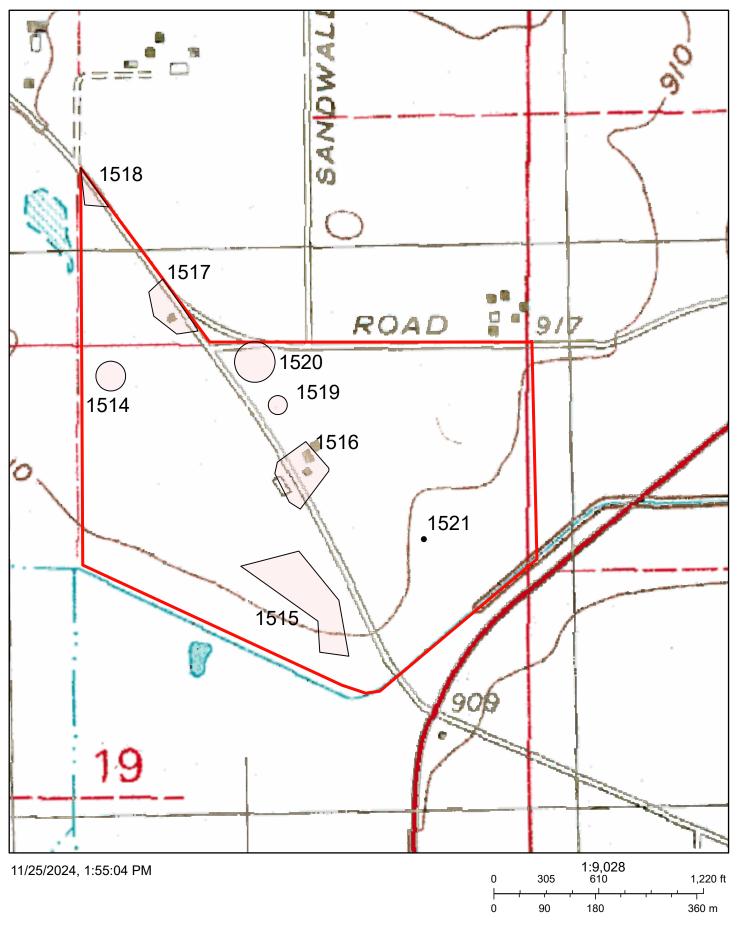


Figure 1. Project area location (USGS 1992).



Kane County, IL/EagleView, Maxar

Figure 2. Aerial photo of project area and sites (Esri 2024).



Kane County, IL/EagleView, Maxar

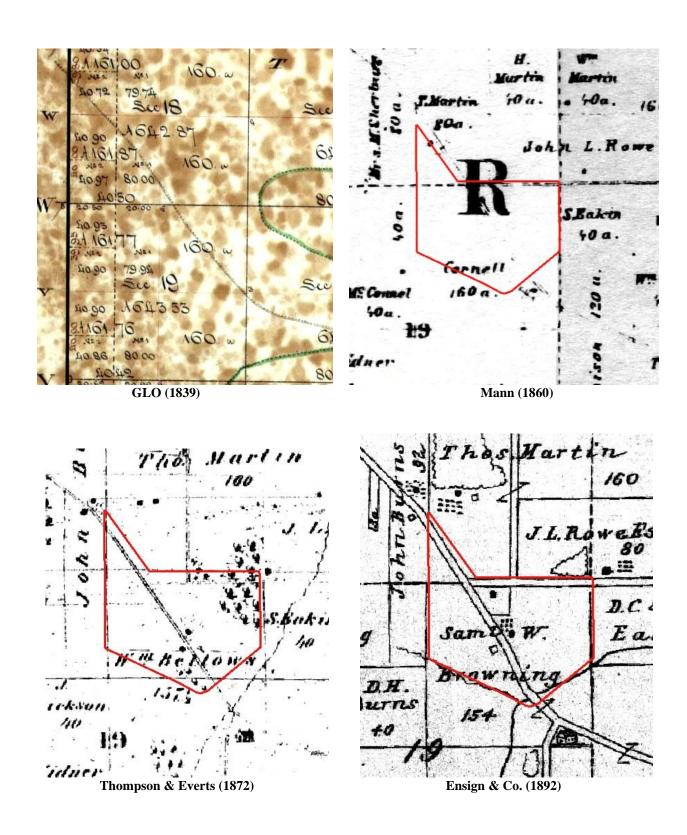


Figure 3. Historic maps of project area. (Continued on next page.)

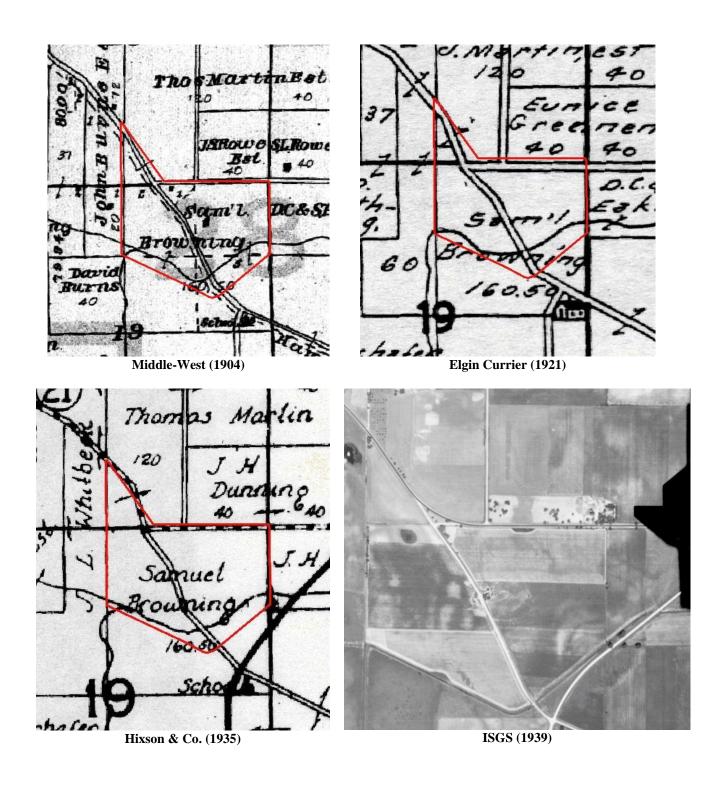


Figure 3 (cont). Historic maps of project area. (Continued on next page.)

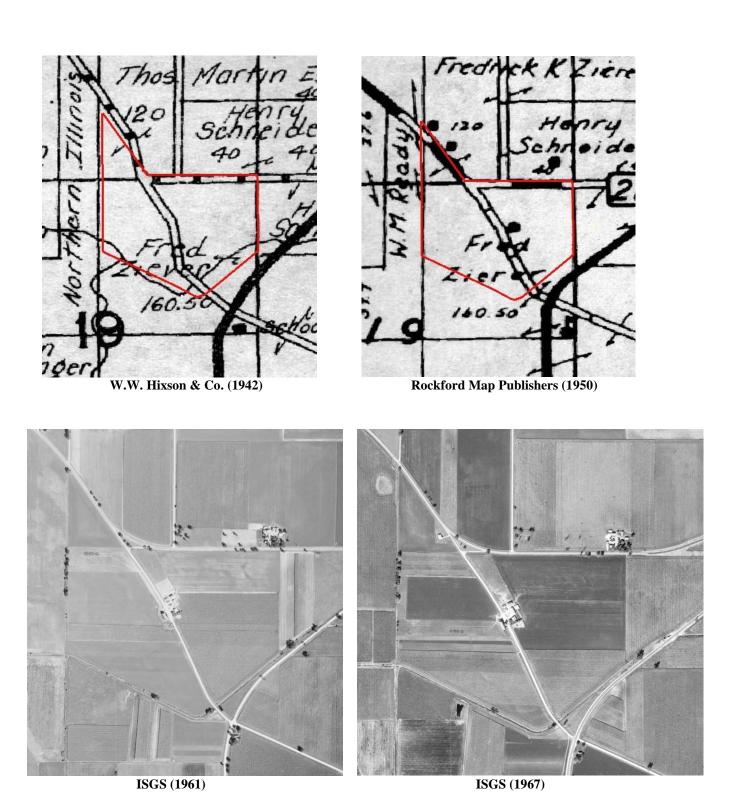


Figure 3 (cont). Historic maps of project area. (Continued on next page.)




Figure 3 (cont). Historic maps of project area. (Continued on next page.)



Google Earth (2021)

Figure 3 (cont). Historic maps of project area.



Site 11K1514: 2 tertiary flakes



Site 11K1515: tertiary flake (top)
Second row (left to right): secondary flake, broken flake, biface fragment
Third row (left to right): broken flake, Pomranky point, broken flake
Fourth row (left to right): biface fragment, broken flake

Figure 4. Photos of artifacts associated with sites 11K1514 and 11K1515.





Figure 5. Photos of site 11K1516 concrete silo and slabs. (Continued on next page.)





Figure 5 (cont). Photos of site 11K1516 concrete foundations and selected artifacts.



Google Earth (2019)



Figure 6. Photos of site 11K1517 former house and artifacts.



Bottle glass, blue transfer print whiteware, and tertiary flake (the beige colored item)



Drill base (left) and tertiary flake (right)

Figure 7. Photos of artifacts associated with site 11K1518 (top) and site 11K1519 (bottom).



Selected historic artifacts



Broken flake

Figure 8. Photos of artifacts associated with sites 11K1520 (top) and 11K1521 (bottom).



County Kane Si	te Name					Revisit N
Field No. AGS1		7.5' Quad	drangle Pingre	e Grove		County Site No. 1514
Ownership Private	Meridian 3	Township 42	N Rang	je 7 E	Section 19	Recorded 2024.11.25
WGS84 Latitude 42.109	737 Lon g	gitude -88.46129	3	Site Area	(sq. m) 1,988	
UTM Nad83 Zone 16	JTM North 4,662,9	993	UTM East 37	9,186		
Known Alternate Names						
ENVIRONMENT						
Topography Other Uplar	nd	Drainage Ba	sin Kishwauke	e		
Nearest Water Supply					(meters AMSL) 277	,
Soil Association Plano-	Elburn-Drummer (s	2247)				
Description The site is an	n extremely low dea	nsity lithic scatter o	on the crest of a	small low	rise on dissected glacia	I lake plain.
•	,	,			ŭ	
SURVEY						
Project Name Hampshire	e East & West Sola	r Farm			_	ct Type Phase I CRM
Ground Cover Bare					Surface Visibility %	% 75
Survey Methods Pedest	rian					
Site Type Other					Standing Struct	ure N
SITE CONDITION						
Extent of Damage Mode	erate Mai	n Cause of Dama	age Agriculture)		
MATERIALS OBSERVED)					
Survey Sampling Strate	gy Total Observa	tion				
Number of Prehistoric	Artifacts (count o	or estimate) 2	Num	ber of His -	toric Artifacts (count	or estimate) 0
N Prehistoric Diag	nostic Artifacts		N	Historic	Diagnostic Artifacts	
N Prehistoric Surf	ace Features		N	Historic	Surface Features	
N Prehistoric Buri	ed Features	Ave. Depth (cm)	0 N	Historic	Buried Features	Ave. Depth (cm) 0
Description Two tertiary	flakes were found o	on the surface.				
TEMPORAL AFFILIATIO	N					
Y Prehistoric Unknown	Woodland	Prot	ohistoric		Frontier Antebellu	ım (1841-April 11, 1861)
Paleoindian	Early Woodla		oric Native Ame	erican	H ``	2, 1861-April 9, 1865)
Archaic	Middle Woodl		oric (generic)			l War (April 10, 1865-1870)
Early Archaic	Late Woodlan		onial (1673-1780		Early Industrial (1	
Middle Archaic	Mississippian		neer (1781-1840)		Urban Industrial (,
Late Archaic	Upper Mississ	sippianFror	ntier (generic; 1	841-1870)	Post-War (1946-pr	resent)
Description No diagnosti	cs were tound.					
Surveyor Balek		les	titution AGS	Que	vey Date 2024.11.13 C	turation Facility N/A
Form By Balek			titution AGS		ort Date 2024.11.13 C	NRHP Listing N
SHPO Log No.			Survey Doc No	=	O. C Dato 2024.11.22	MAIN LISTING IN
		J J				

SHPO Log No.
Compliance Status

Updated 2023.12.20

County Kane	Site Name						Revisit N
Field No. AGS2		7.5' Qua	adrangle P	ingree Grov	/e		County Site No. 1515
Ownership Private	Meridian 3	Township 42	N I	Range 7	Е	Section 19	Recorded 2024.11.25
WGS84 Latitude 42.10	6199 Lon g	gitude -88.4571	51	Site A	Area (sq	. m) 13,355	
UTM Nad83 Zone 16	UTM North 4,662,	594	UTM Eas	st 379,522			
Known Alternate Name	es						
ENVIRONMENT							
Topography Other Upla	and	Drainage B	asin Kishw	aukee			
Nearest Water Supply	South Br Kishwauk				tion (me	eters AMSL) 27	7
Soil Association Pland	o-Elburn-Drummer (s	32247)					
	a widely scattered lo dissected glacial lak	-	rchaic lithic s	scatter on th	ne erode	d upper slopes an	d crest of a relatively large,
SURVEY							
Project Name Hampshi	ire East & West Sola	r Farm				Proje	ct Type Phase I CRM
Ground Cover Bare					Sı	urface Visibility	% 75
Survey Methods Pede	strian						
Site Type Unknown						Standing Struc	ture N
SITE CONDITION							
Extent of Damage Mod	derate Mai	n Cause of Dam	nage Agric	ulture			
MATERIALS OBSERVE	D						
Survey Sampling Stra	tegy Total Observa	tion					
Number of Prehistoric	Artifacts (count o	or estimate) 8	ı	Number of	Histori	c Artifacts (cour	nt or estimate) 0
Y Prehistoric Dia	agnostic Artifacts			N Hist	oric Dia	gnostic Artifact	s
N Prehistoric Su	rface Features			N Hist	oric Su	rface Features	
N Prehistoric Bu	ried Features	Ave. Depth (cm)	0	N Hist	oric Bu	ried Features	Ave. Depth (cm) 0
Description Artifacts inc	clude 1 secondary fla	ake, 1 tertiary flak	e, 3 broken	flakes, 2 bif	ace frag	ments, and a poss	sible Pomranky point.
TEMPORAL AFFILIATION	ON						
Prehistoric Unknown	Woodland	Pro	otohistoric			Frontier Antebell	um (1841-April 11, 1861)
Paleoindian	Early Woodla		toric Native	American		╡	2, 1861-April 9, 1865)
Archaic	Middle Wood		storic (gener			i	ril War (April 10, 1865-1870)
Early Archaic	Late Woodlar		lonial (1673			Early Industrial (1871-1900)
Middle Archaic	Mississippiar	Pio	neer (1781-	1840)		Urban Industrial	
Y Late Archaic	Upper Missis	sippian Fro	ontier (genei	ric; 1841-18	70)	Post-War (1946-	present)
Description Pomranky	points date to the La	te Archaic (1300-	500 B.C.) (c	Justice 1987	7).		
Surveyor Balek		Ins	stitution A	.GS S	Survey I	Date 2024.11.16	Curation Facility N/A
Form By Balek		Ins	stitution A	GS F	Report D	Date 2024.11.22	NRHP Listing N

Compliance Status HRPA N

SHPO 1st Survey Doc No.

SHPO Log No.

County Kane	Site I	Name					Revisit N
Field No. AGS	3		7.5' Quad	Irangle Pingree Gi	rove		County Site No. 1516
Ownership Pr	ivate	Meridian 3	Township 42	N Range 7	Е	Section 19	Recorded 2024.11.25
WGS84 Latitu	de 42.108181	Long	jitude -88.457254	4 Site	Area (s	q. m) 7,709	
UTM Nad83 Z	one 16 UTN	// North 4,662,8	314	UTM East 379,51	17		
Known Altern	ate Names						
ENVIRONMEN	IT						
Topography	Other Upland		Drainage Ba	sin Kishwaukee			
Nearest Wate	r Supply Sou	ith Br Kishwauke	ee River	Ele	vation (m	neters AMSL) 277	
Soil Associat	ion Plano-Elb	urn-Drummer (s	2247)				
			rith standing struct es of Reinking Roa		tter situate	ed on a low rise on d	issected glacial lake plain. It
SURVEY							
Project Name	Hampshire Ea	ast & West Sola	r Farm			Projec	t Type Phase I CRM
Ground Cove	r Bare	Brush	Grass		8	Surface Visibility %	6 75
Survey Metho	ods Pedestriar	า					
Site Type Ha	bitation					Standing Structu	ure Y
SITE CONDIT	ON						
Extent of Dar	nage Destroye	ed Mai r	n Cause of Dama	ige Development			
MATERIALS (BSERVED						
Survey Samp	ling Strategy	Representative	Sample Observat	tion			
Number of P	rehistoric Arti	ifacts (count c	or estimate) 0	Number	of Histor	ic Artifacts (count	or estimate) 75
N Prehi	storic Diagno	stic Artifacts		Y Hi	storic Di	agnostic Artifacts	
N Prehi	storic Surface	e Features		Y Hi	storic Su	ırface Features	
N Prehi	storic Buried	Features A	ve. Depth (cm)	0 N Hi	storic Bu	uried Features	Ave. Depth (cm) 0
Description 7	he site contain	s a concrete silo	o, concrete slabs a	nd foundations, and	l artifact s	catter (stoneware, w	hiteware,window glass,
t	ottle glass, pro	celain, iron, clot	hing fragments.				
TEMPORAL A	FFILIATION						
Prehistoric	Unknown	Woodland	Prote	ohistoric		Frontier Antebellu	m (1841-April 11, 1861)
Paleoindiar		Early Woodla	nd Histo	oric Native America	n	Civil War (April 12	, 1861-April 9, 1865)
Archaic		Middle Woodl	and Histo	oric (generic)		Frontier Post-Civil	War (April 10, 1865-1870)
Early Archa	ic	Late Woodlan	d Colo	nial (1673-1780)	Y	Early Industrial (18	871-1900)
Middle Arch	—	Mississippian		eer (1781-1840)	Y	Urban Industrial (1	,
Late Archai		Upper Mississ		tier (generic; 1841-	· <u> </u>	Post-War (1946-pr	,
	at least one stru naps/aerials.	ıcture appears iı	n the site area on t	he 1872 (Thompsor	n & Everts	s 1872) to 2015 (Goo	gle Earth 2015)
Surveyor Bale	k		Inst	itution AGS	Survey	Date 2024.11.15 C	uration Facility N/A
Form By Bale	k		Inst	itution AGS	Report	Date 2024.11.22	NRHP Listing N

SHPO 1st Survey Doc No.

SHPO Log No.
Compliance Status

Updated 2023.12.20

County Kane Si	te Name					Revisit N
Field No. AGS4		7.5' Quadi	rangle Pingree Gr	ove		County Site No. 1517
Ownership Private	Meridian 3	Township 42	N Range 7	Е	Section 18	Recorded 2024.11.25
WGS84 Latitude 42.1107	721 Lon ç	gitude -88.460053	Site	Area (s	sq. m) 3,614	
UTM Nad83 Zone 16	JTM North 4,663,	100	UTM East 379,29)1		
Known Alternate Names						
ENVIRONMENT						
Topography Other Uplar	nd	Drainage Bas	sin Kishwaukee			
Nearest Water Supply	South Br Kishwauk	ee River	Elev	vation (r	meters AMSL) 27	77
Soil Association Plano-	Elburn-Drummer (s	2247)				
Description The site is ar	n historic artifact sc	atter situated on an	eroded rise on dis	sected gl	acial lake plain.	
SURVEY						_
Project Name Hampshire	e East & West Sola	r Farm				ect Type Phase I CRM
Ground Cover Bare				,	Surface Visibility	% 75
Survey Methods Pedest	rian				. "	
Site Type Habitation					Standing Struc	cture N
SITE CONDITION	. 84-1-	- O f D	5			
Extent of Damage Destr	•	n Cause of Dama	ge Development			
MATERIALS OBSERVED						
Survey Sampling Strate			Normalisan	-£11!-4-	A	
Number of Prehistoric	-	or estimate) ()			ric Artifacts (cou	•
N Prehistoric Diag					iagnostic Artifact	IS
N Prehistoric Surf		No Donth (am) (urface Features	Ave Denth (em) 0
N Prehistoric Buri		Ave. Depth (cm)			uried Features	Ave. Depth (cm) 0
aslo found.	are dominated by I	imestone, asphalt a	and concrete chunk	s. A porc	elain ceramic shere	d and bottle glass shard were
TEMPORAL AFFILIATIO	N					
Prehistoric Unknown	Woodland	Proto	historic	Г	Frontier Antebel	lum (1841-April 11, 1861)
Paleoindian	Early Woodla	H	ric Native America	n	=	12, 1861-April 9, 1865)
Archaic	Middle Woodl	and Histo	ric (generic)	F	≓ ``	vil War (April 10, 1865-1870)
Early Archaic	Late Woodlan		nial (1673-1780)		Early Industrial	(1871-1900)
Middle Archaic	Mississippian	Pione	eer (1781-1840)		Urban Industrial	(1901-1945)
Late Archaic	Upper Mississ	sippian Front	ier (generic; 1841-1	1870) Y	Post-War (1946-	present)
Description A structure is	depicted in the sit	e area on the 1967	(SGS 1967) to 202	0 (Googl	e Earth 2020) aeria	ıls.
Surveyor Balek		Insti	tution AGS	Survey	Date 2024.11.15	Curation Facility N/A
Form By Balek			tution AGS	Report	Date 2024.11.22	NRHP Listing N
SHPO Log No.		SHPO 1 st Sı	urvey Doc No.			

Compliance Status

County Kane	Site Name					Revisit N
Field No. AGS5		7.5' Quadr	angle Pingree Gr	ove		County Site No. 1518
Ownership Private	Meridian 3 To	wnship 42	N Range 7	E	Section 18	Recorded 2024.11.25
WGS84 Latitude 42.11	2623 Longitu	le -88.461794	Site	Area (so	ı. m) 1,710	
UTM Nad83 Zone 16	UTM North 4,663,314	ι	JTM East 379,15	1		
Known Alternate Name	s					
ENVIRONMENT						
Topography Other Upla	and	Drainage Basi	in Kishwaukee			
Nearest Water Supply		•		ation (m	eters AMSL) 27	7
Soil Association Pland				,	,	
	an extremely low density	•	ontier & Urban Ind	ustrial arti	fact scatter on nea	rly level portion of dissected
SURVEY						
Project Name Hampshi	re East & West Solar Far	·m			Proje	ct Type Phase I CRM
Ground Cover Bare				S	urface Visibility	% 75
Survey Methods Pede	strian					
Site Type Unknown					Standing Struc	ture N
SITE CONDITION						
Extent of Damage Unk	nown Main Ca	use of Damag	je			
MATERIALS OBSERVE	:D					
Survey Sampling Stra	tegy Total Observation					
Number of Prehistoric	Artifacts (count or es	timate) 1	Number o	of Histori	c Artifacts (coun	nt or estimate) 4
N Prehistoric Dia	gnostic Artifacts		Y His	storic Dia	agnostic Artifact	s
N Prehistoric Su	rface Features		N His	storic Su	rface Features	
N Prehistoric Bu	ried Features Ave.	Depth (cm) 0	N His	storic Bu	ried Features	Ave. Depth (cm) 0
Description Four bottle	glass shards, 1 blue tran	sfer print whitev	vare, & a tertiary fla	ake were	observed.	
TEMPORAL AFFILIATION	NC	_			_	
Y Prehistoric Unknown	Woodland	Protol	nistoric	L	╡	um (1841-April 11, 1861)
Paleoindian	Early Woodland	=	ic Native Americar	` <u> </u>	╡ `'	2, 1861-April 9, 1865)
Archaic	Middle Woodland	=	ic (generic)	<u> </u>	╡	ril War (April 10, 1865-1870)
Early Archaic	Late Woodland	=	ial (1673-1780)		_Early Industrial (,
Middle Archaic Late Archaic	Upper Mississippi	=	er (1781-1840) er (generie: 1941-1	970)	Urban Industrial Post-War (1946-p	` '
			er (generic; 1841-1	· · <u>-</u>	_	
·	1905-1911 B.R.G. Co (S	•	cted in site area or	Time 1860	лпар (мапп төөо)). A makers mark on a bottle
Surveyor Balek		Instit	tution AGS	Survey	Date 2024.11.15	Curation Facility N/A
Form By Balek		Instit	tution AGS	Report	Date 2024.11.23	NRHP Listing N
SHPO Log No.		SHPO 1 st Su	rvey Doc No.			

Compliance Status

Updated 2023.12.20

County Kane	Site Name				Revisit N			
Field No. AGS6		7.5' Quadrangle	Pingree Grove		County Site No. 1519			
Ownership Private	Meridian 3 Town	ship 42 N	Range 7	E Section 19	Recorded 2024.11.25			
WGS84 Latitude 42.109	9385 Longitude	-88.457961	Site Area	a (sq. m) 775				
UTM Nad83 Zone 16	UTM North 4,662,949	UTM E	ast 379,461					
Known Alternate Name	s							
ENVIRONMENT								
Topography Other Upla	and Dra	inage Basin Kisl	nwaukee					
	South Br Kishwaukee River	•		n (meters AMSL) 27	7			
	-Elburn-Drummer (s2247)			,				
	an extremely small low densi	tv lithic scatter on	a nearly level por	tion of dissected glacial	lake plain.			
, , , , , , , , , , , , , , , , , , , ,	on a construction	.,	aay .a.a. pa.	aon or alcocolou glacia.	Take planin			
SURVEY								
Project Name Hampshi	re East & West Solar Farm			Proje	ct Type Phase I CRM			
Ground Cover Bare Surface Visibility % 75								
Survey Methods Pedes	strian							
Site Type Unknown				Standing Struct	ture N			
SITE CONDITION								
Extent of Damage Mod	lerate Main Cause	e of Damage Ag	riculture					
MATERIALS OBSERVE	D							
Survey Sampling Strat	egy Total Observation							
Number of Prehistoric	Artifacts (count or estim	ate) 2	Number of His	storic Artifacts (coun	t or estimate) 0			
N Prehistoric Dia	gnostic Artifacts		N Histori	c Diagnostic Artifacts	S			
N Prehistoric Sur	rface Features		N Histori	c Surface Features				
N Prehistoric Bu	ried Features Ave. De	pth (cm) 0	N Histori	c Buried Features	Ave. Depth (cm) 0			
Description A tertiary fla	ake and the base to a drill we	ere found.						
TEMPORAL AFFILIATION	ON							
Y Prehistoric Unknown	Woodland	Protohistori	С	Frontier Antebell	um (1841-April 11, 1861)			
Paleoindian	Early Woodland	Historic Nati	ve American	Civil War (April 1	2, 1861-April 9, 1865)			
Archaic	Middle Woodland	Historic (ger	neric)	Frontier Post-Civ	il War (April 10, 1865-1870)			
Early Archaic	Late Woodland	Colonial (16	73-1780)	Early Industrial (1	1871-1900)			
Middle Archaic	Mississippian	Pioneer (178	31-1840)	Urban Industrial	(1901-1945)			
Late Archaic	Upper Mississippian	Frontier (ge	neric; 1841-1870)	Post-War (1946-p	resent)			
Description No diagnos	tics were found.							
				_				
Surveyor Balek		Institution		vey Date 2024.11.16 (-			
Form By Balek		Institution	-	oort Date 2024.11.23	NRHP Listing N			
SHPO Log No.	SI	HPO 1 st Survey l	Doc No.					

Compliance Status

Updated 2023.12.20

County Kane Site	e Name					Revisit N
Field No. AGS7		7.5' Quad	rangle Pingree	e Grove		County Site No. 1520
Ownership Private	Meridian 3	Township 42	N Rang	e 7 E	Section 19	Recorded 2024.11.25
WGS84 Latitude 42.1099	12 Lon ç	gitude -88.458368	3	Site Area	(sq. m) 3,143	
UTM Nad83 Zone 16 U	TM North 4,663,0	800	UTM East 37	9,429		
Known Alternate Names						
ENVIRONMENT						
Topography Other Upland	d	Drainage Bas	sin Kishwaukee	9		
Nearest Water Supply S	outh Br Kishwauk	ee River		Elevation	(meters AMSL) 27	7
Soil Association Plano-E	Iburn-Drummer (s	2247)				
Description The site is an	historic artifact sc	atter on a low rise o	on dissected gla	acial lake p	ain.	
			· ·	·		
SURVEY						
Project Name Hampshire	East & West Sola	r Farm			-	ct Type Phase I CRM
Ground Cover Bare					Surface Visibility	% 75
Survey Methods Pedestri	ian					
Site Type Habitation					Standing Struct	cure N
SITE CONDITION						
Extent of Damage Destro	yed Mai i	n Cause of Dama	ge Developme	ent		
MATERIALS OBSERVED						
Survey Sampling Strate	gy Representative	e Sample Observati				
Number of Prehistoric A	rtifacts (count o	or estimate) 0	Numb	er of Hist	oric Artifacts (coun	t or estimate) 50
N Prehistoric Diagr	nostic Artifacts		Υ	Historic	Diagnostic Artifacts	8
N Prehistoric Surfa	ice Features		N	Historic	Surface Features	
N Prehistoric Burie	ed Features A	Ave. Depth (cm)) N	Historic	Buried Features	Ave. Depth (cm) 0
		n), whiteware (plair	n, gray transfer	print), milk	glass, bottle glass, wir	ndow glass, brick, iron, and a
plastic button	were observed.					
TEMPORAL AFFILIATION	I			ı		
Prehistoric Unknown	Woodland		historic			um (1841-April 11, 1861)
Paleoindian	Early Woodla		ric Native Ame	rican	=	2, 1861-April 9, 1865)
Archaic	Middle Woodl		oric (generic)			il War (April 10, 1865-1870)
Early Archaic	Late Woodlan		nial (1673-1780)	·	Early Industrial (1	•
Middle Archaic Late Archaic	Mississippian Upper Mississ		eer (1781-1840)			•
			tier (generic; 18	,	Post-War (1946-p	
Description A structure is	snown in the site a	area on the 1892 (E	ensign & Co. 18	392) & 190 ²	(Middle-West 1904) i	парѕ.
Surveyor Balek		lno4	itution AGS	Sura	ov Nate 2024 11 16 (Curation Facility N/A
Form By Balek			itution AGS		ort Date 2024.11.10 C	NRHP Listing N
SHPO Log No.			urvey Doc No	•	Dato 2024.11.23	MAIN LIBRING IN
J J 209 110.		5 5 . 6	a. 10, 200 NO	•		

Compliance Status


Updated 2023.12.20

County Kane Si	te Name					Revisit N
Field No. AGS8		7.5' Quadr	angle Pingree	Grove		County Site No. 1521
Ownership Private	Meridian 3 T	ownship 42	N Range	7 E	Section 19	Recorded 2024.11.25
WGS84 Latitude 42.107	111 Longit u	de -88.454591	s	ite Area (so	q. m) 0	
UTM Nad83 Zone 16 U	JTM North 4,662,692	ı	JTM East 379,	736		
Known Alternate Names	;					
ENVIRONMENT						
Topography Other Uplar	nd	Drainage Bas	in Kishwaukee			
Nearest Water Supply		River	E	levation (m	neters AMSL) 27	7
Soil Association Plano-l					,	
Description The site is a		•	early level portio	n of dissecte	ed glacial lake plain	
•			, ,			
SURVEY						
Project Name Hampshire	e East & West Solar Fa	arm			Proje	ct Type Phase I CRM
Ground Cover Bare				S	Surface Visibility	% 75
Survey Methods Pedest	trian					
Site Type Isolated Find					Standing Struct	ture N
SITE CONDITION						
Extent of Damage Mode	erate Main C	ause of Damaç	ge Agriculture			
MATERIALS OBSERVED)					
Survey Sampling Strate	gy Total Observation					
Number of Prehistoric	Artifacts (count or e	stimate) 1	Numbe	r of Histor	ic Artifacts (coun	t or estimate) 0
Y Prehistoric Diag	gnostic Artifacts		N	Historic Di	agnostic Artifacts	s
N Prehistoric Surf	ace Features		N	Historic Su	ırface Features	
N Prehistoric Buri	ed Features Ave	. Depth (cm) 0	N	Historic Bu	ried Features	Ave. Depth (cm) 0
Description A broken flak	ce was found.					
TEMPORAL AFFILIATION	N					
Y Prehistoric Unknown	Woodland	Protol	historic		Frontier Antebell	um (1841-April 11, 1861)
Paleoindian	Early Woodland	Histor	ic Native Ameri	can	Civil War (April 1	2, 1861-April 9, 1865)
Archaic	Middle Woodland	Histor	ric (generic)	<u> </u>	≓	ril War (April 10, 1865-1870)
Early Archaic	Late Woodland		ial (1673-1780)	Ļ	Early Industrial (
Middle Archaic	Mississippian	=	er (1781-1840)		Urban Industrial	` '
Late Archaic	Upper Mississipp	oianFronti	er (generic; 184	1-1870)	Post-War (1946-p	present)
Description No diagnostic	cs were found.					
Surveyor Dalak		la a C	hution ACC	Cumran	Date 2024 44 47 4	Curation Equility N/A
Surveyor Balek			tution AGS	-		Curation Facility N/A
Form By Balek		instii	tution AGS	Report	Date 2024.11.23	NRHP Listing N

SHPO 1st Survey Doc No.

SHPO Log No.
Compliance Status

Updated 2023.12.20





Kane County
Hampshire
16N845 Reinking Rd
Section:19-Township:42N-Range:7E
IEPA
New Construction, Rutland East Solar Farm LLC

November 3, 2024

Robert McNeill Surya Powered 141 W. Jackson Blvd. Suite 1692 Chicago, IL 60604 PLEASE REFER TO: SHPO LOG #006102124

SURVEY REQUEST

The Illinois State Historic Preservation Office is required by the Illinois State Agency Historic Resources Preservation Act (20 ILCS 3420, as amended, 17 IAC 4180) to review all state funded, permitted, or licensed undertakings for their effect on cultural resources. We have received information indicating that the referenced project will, pursuant to that law, require comments from our office and our comments follow. Should you have any contrary information, please contact our office at the number below.

According to the information provided there is no federal involvement in your project. Be aware that the state law is less restrictive than the federal cultural resource laws concerning archaeology. Therefore, if your project will use federal loans or grants, need federal agency permits, or is on federal property then your project must be reviewed by us pursuant to the National Historic Preservation Act of 1966, as amended. Please notify us immediately if such is the case.

Portions of the project area are within a zone adjacent to South Branch Kishwaukee River with a high probability of containing significant archaeological resources. Accordingly, a Phase I archaeological survey to locate, identify, and record all archaeological resources within these zones, at a legal minimum, will be required. This decision is based upon our understanding that there has not been any large-scale disturbance of the ground surface (excluding agricultural activities) or major construction activity within the project area which would have destroyed existing cultural resources prior to your project. If the area has been disturbed, please contact our office with the appropriate written and/or photographic evidence. Our most recently updated list of archaeological contractors, maintained as a courtesy, is available on our website. A copy of our letter with the SHPO Log Number should be provided to the selected professional archaeological contractor to ensure that the survey results are connected to your project.

If you have questions, please contact Jeff Kruchten, Principal Archaeologist, at 217/785-1279 or jeff.kruchten@illinois.gov.

Project effects to historic properties within the visual APE are under review. If you have additional questions abut this, please contact Steve Dasovich, Cultural Resources Manager, at 217/782-7441 or steve.dasovich@illinois.gov.

Sincerely,

Carey L. Mayer, AIA

Carey L. Mayer



Kane County
Hampshire
16N845 &17N030 Reinking Rd
Sections:18,19-Township:42N-Range:7E
IEPA
New Construction, Rutland West Solar Farm LLC

November 3, 2024

Robert McNeill Surya Powered 141 W. Jackson Blvd. Suite 1692 Chicago, IL 60604 PLEASE REFER TO: SHPO LOG #007102124

SURVEY REQUEST

The Illinois State Historic Preservation Office is required by the Illinois State Agency Historic Resources Preservation Act (20 ILCS 3420, as amended, 17 IAC 4180) to review all state funded, permitted, or licensed undertakings for their effect on cultural resources. We have received information indicating that the referenced project will, pursuant to that law, require comments from our office and our comments follow. Should you have any contrary information, please contact our office at the number below.

According to the information provided there is no federal involvement in your project. Be aware that the state law is less restrictive than the federal cultural resource laws concerning archaeology. Therefore, if your project will use federal loans or grants, need federal agency permits, or is on federal property then your project must be reviewed by us pursuant to the National Historic Preservation Act of 1966, as amended. Please notify us immediately if such is the case.

Portions of the project area are within a zone adjacent to South Branch Kishwaukee River with a high probability of containing significant archaeological resources. Accordingly, a Phase I archaeological survey to locate, identify, and record all archaeological resources within these zones, at a legal minimum, will be required. This decision is based upon our understanding that there has not been any large-scale disturbance of the ground surface (excluding agricultural activities) or major construction activity within the project area which would have destroyed existing cultural resources prior to your project. If the area has been disturbed, please contact our office with the appropriate written and/or photographic evidence. Our most recently updated list of archaeological contractors, maintained as a courtesy, is available on our website. A copy of our letter with the SHPO Log Number should be provided to the selected archaeological contractor to ensure that the survey results are connected to your project.

If you have questions, please contact Jeff Kruchten, Principal Archaeologist, at 217/785-1279 or jeff.kruchten@illinois.gov.

Project effects to historic properties within the visual APE are under review. If you have additional questions abut this, please contact Steve Dasovich, Cultural Resources Manager, at 217/782-7441 or steve-dasovich@illinois.gov.

Sincerely,

Carey L. Mayer, AIA



Kane County
Hampshire
SW of Big Timber Rd & Reinking Rd
Sections:18,19-Township:42N-Range:7E
Ineligible Sites: 11K1514,1515,1516,1517,1518
IEPA, AGS
New Construction, Rutland West Solar Farm LLC

December 18, 2024

Tej Patel Surya Powered LLC 1111 South Wabash Avenue Chicago, IL 60605 PLEASE REFER TO: SHPO LOG #007102124

The Illinois State Historic Preservation Office is required by the Illinois State Agency Historic Resources Preservation Act (20 ILCS 3420, as amended, 17 IAC 4180) to review all state funded, permitted, or licensed undertakings for their effect on cultural resources. Pursuant to this, we have received information regarding the referenced project for our comment.

Our staff has reviewed the specifications under the state law and assessed the impact of the project as submitted by your office. We have determined, based on the available information, that no significant historic, architectural, or archaeological resources will be affected within the proposed project area.

According to the information you have provided there is no federal involvement in your project. Be aware that the state law is less restrictive than the federal cultural resource laws concerning archaeology. If your project will use federal loans or grants, need federal agency permits, use federal property, or involve assistance from a federal agency then your project must be reviewed under the National Historic Preservation Act of 1966, as amended. Please notify us immediately if such is the case.

This approval remains in effect for two (2) years from date of issuance. It does not pertain to any discovery during construction, nor is it a clearance for purposes of the Illinois Human Remains Protection Act (20 ILCS 3440).

Please retain this letter in your files as evidence of compliance with the Illinois State Agency Historic Resources Preservation Act.

If further assistance is needed, please contact Jeff Kruchten, Principal Archaeologist, at 217/785-1279 or jeff.kruchten@illinois.gov.

Sincerely,

Carey L. Mayer Carey L. Mayer, AIA